

#### **BOARD OF TRUSTEES**

Ty Cobb • Chairman Washington, DC

Patrick Von Bargen • Vice-Chair Washington, DC

Bud Marx • Secretary-Treasurer Laguna Beach, CA

James E. Babbitt Flagstaff, AZ

New York, NY

Flagstaff, AZ Carter F. Bales John Milliken

David Bonderman Fort Worth, TX

Jennifer Speers Salt Lake City, UT

Salt Lake City, UT

Steve Martin

**Ethel Branch** Seattle, WA Don Budinger Rebecca Tsosie Phoenix, AZ

Phoenix, AZ Louis H. Callister Charles F. Wilkinson Boulder. CO

Salt Lake City, UT

Hansjoerg Wyss Jackson, WY

Pam Eaton Denver. CO

N. Scott Momaday Poet Laureate Santa Fe. NM

John Echohawk Boulder, CO

Bert Fingerhut Palo Alto, CA

Jim Enote Zuni, NM

Mathew G. Garver Atlanta, GA

William O. Grabe Greenwich, CT

Phoenix, AZ

Sarah Krakoff Boulder, CO

John Leshy San Francisco, CA In Memory of Service:

**David Getches Emeritus Board Chair** 

Jim Trees Founder and **Emeritus Chair** 

Stewart L. Udall Counselor

#### Thanks to you, we are...

## CELEBRATING 30 YEARS OF THE GRAND CANYON TRUST!


In this report...

- See our map highlighting 30 years of conservation accomplishments—pages 14 15
- Learn about our new "Turquoise Circle" of supporters—page 27
- Learn about an online art auction to benefit the Trust—inside back cover

In the coming year...

- Look for our new website and logo
- You'll be invited to 30th anniversary celebratory events
- We will continue to fight to protect the Colorado Plateau's natural and cultural resources and build prosperous communities throughout the region

Thank you for all you do to make this work—and a protected Colorado Plateau—possible!



## LETTER FROM THE EXECUTIVE DIRECTOR

THIRTY YEARS AGO, a group of leading western conservationists gathered in San Francisco with an urgent sense that the Grand Canyon needed a guardian tasked with protecting it against a diverse array of late twentieth century threats spreading far beyond the national park. Nearby coalfired power plants were fouling the air, filling the streams with mercury, and obliterating the world famous views. The impoverished Colorado River leaking through Glen Canyon Dam, no longer a livable home for native fish, was also eroding the beaches and archaeological sites deep within the canyon. Tens of thousands of annual sightseeing overflights had begun shattering the silence that had prevailed since time began. Uranium miners were delving for highly radioactive ore in the breccia pipes that penetrate the earth around the Canyon and are intimately connected with the groundwater feeding precious springs in places like Elves Chasm and Havasu Canyon.

At that 1984 meeting, the conservationists established the Grand Canyon Trust, with the aim that the new group would have the scientific wisdom, political savvy, legal muscle, and the financial resources to deal effectively with get-rich-quick schemes, industrial giants, and failed federal policies.

It was a new model for a regional conservation group, where the voices and financial support of the members are critical components of success.

Today, as we celebrate the first thirty years of the Grand Canyon Trust, I am gratified to report that together we and our predecessors have accomplished much. Navajo Generating Station has scrubbed its sulfur dioxide emissions and the Mohave Generating Station has closed altogether. Though imperfect, the Grand Canyon Protection Act mandates that Glen Canyon Dam is managed to protect and restore the resources in the Canyon. Upstream, the federal government is removing millions of tons of radioactive uranium mill tailings from the river's floodplain. The out-of-control overflights have at least been capped and constrained to certain corridors and timeframes so that the natural quiet of the canyon can be widely experienced. And, for at least the next eighteen years, no new uranium mining claims will be established anywhere around the park. None of this could have happened without the support of our members, and, as we pause to celebrate, we want to thank you for all you do to keep the canyon grand!


Looking to the next thirty years, it seems that every generation is challenged to see whether we cherish our special places enough to protect them intact. Today, the Grand Canyon is threatened by massive tourist developments, including the proposed new sacrilege of a tramway that would carry 10,000 people down to the river level each day. Fortunately, the Trust's long investment in developing a genuine Native America program has positioned us to work together with the many tribal people who oppose this catastrophically bad idea. As the aged coal plants shut down, we are working toward a transition to renewable energy with tangible, onthe-ground projects in partnership with native people. Perhaps the greatest threat of all is that few people will have a deep, heart connection to our natural heritage in our increasingly hectic urban world. That is why the Trust's volunteer program is focused on training the next generation of conservation leaders.

Many thanks to you for joining us on this journey. We are looking forward to another 30 years!

Bill Hedden

Bili Headen

Executive Director and Grand Canyon Trust Member



**P.S.** If you want to learn more about our work, we are launching a completely new website and unveiling a new Trust logo at the beginning of 2015. Be sure to check in on us at: **www.grandcanyontrust.org.** 

## DEFENDING THE GRAND CANYON FROM A TRAMWAY DEVELOPMENT



## **10,000:** Potential number of tourists that would be taken into the Grand Canyon by the proposed Escalade tramway.

The Trust is working closely with local Navajo families to fight off a proposal for a 1.4-mile tramway that would take as many as 10,000 visitors a day to the bottom of the Grand Canyon. The tram's destination would be the Confluence, where the Little Colorado River merges with the Colorado River.

The National Park Service recently declared the project to be one of the biggest threats to Grand Canyon National Park in its 95-year history, and the entire area is sacred to Navajo, Hopi, Zuni, and other native people of the Grand Canyon region.

Throughout 2014, the Save the Confluence coalition, spearheaded by Navajo families who live near the proposed project site, worked with the Trust to oppose the Escalade proposal at every turn. As a result of the coalition's increased advocacy, the project failed to make it on to the Navajo Nation Council agenda this past summer. In response, the developers have "grounded" the project for at least a year.

This is a solid victory, but the fight isn't over yet. The developers are regrouping to gain project approval from the Council and the new president of the Navajo Nation following the November election.

OPPOSITE PAGE: Proposed Escalade development site and tramway route into the Grand Canyon.

NPS PHOTO WITH ESCALADE PROPOSAL OUTLINE BY MARY WILLIAMS

BELOW: Save the Confluence Coalition members in downtown Flagstaff, August 2014. LYNN HAMILTON BOTTOM LEFT: Trust staffer Deon Ben and Mary Martin at the Save the Confluence radio broadcast on KTNN, July 2014. ROGER CLARK

BOTTOM RIGHT: Save the Confluence families and Hopi and Zuni leaders meet at the proposed Escalade development site. ROSANDA SEUTOPKA







The western Navajo region where the development would be located desperately needs economic development. But there are better ways to bring prosperity to the reservation. With that goal in mind, the Trust is helping to facilitate sustainable economic development strategies with Navajo leaders (see page 7 for more details).

In the future, these strategies will arm tribal communities with culturally appropriate alternatives to proposals from outside developers. We are working to demonstrate that economic development is possible without desecrating sacred sites and destroying pristine Grand Canyon views and wilderness solitude.



## FIGHTING URANIUM POLLUTION AND SUPPORTING RENEWABLE ENERGY INVESTMENTS



Since spearheading a 2012 ban on new uranium mining claims in the Grand Canyon watershed, we have vigorously defended against multiple attempts by industry to overturn this visionary action. In October of this year, we gained our second victory in as many years when a federal judge upheld the ban in response to yet another industry attempt to roll back protections.

Early this year, we negotiated to halt activities at the Canyon uranium mine at the mouth of Havasu Canyon (see map on opposite page). The Canyon Mine threatens irreversible damage to the Havasupai people, who are co-plaintiffs to the lawsuit, and to the Grand Canyon's water and wildlife. All activities at the mine are stopped until we receive a final ruling on the merits of our lawsuit (which seeks to permanently shut down the mine) or until the end of 2014.

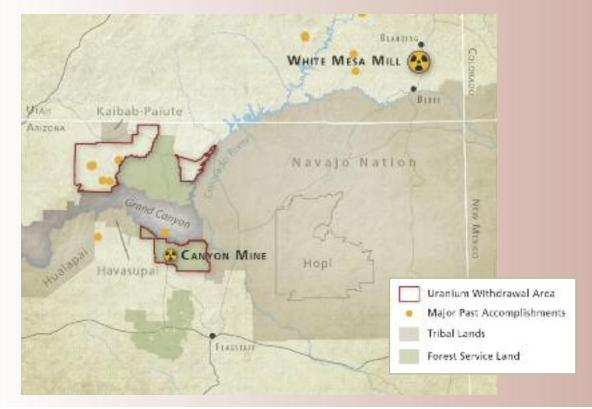


ROGER CLARK

**810,000 acres:** The amount of federal public land that BLM has allocated for oil shale and tar sand leasing. The Trust's challenge to this decision is a fight for the Plateau's air, water, and land, and for our global climate future.

In early 2014, the Trust filed a lawsuit to force the White Mesa Uranium Mill to comply with the Clean Air Act. White Mesa is the only operating uranium mill in the country, and is emitting radon in excess of federal air quality standards and failing to meet federal clean-up requirements.

The use of federal public land for the extraction of high-carbon and water-intensive fuels like oil shale and tar sands takes our region and our nation in exactly the wrong direction. The Trust is currently litigating the allocation of over 810,000 acres of federal public land for oil shale and tar sands mining. Additionally, we are preparing an aggressive challenge to BLM's decision to offer the first federal tar sands lease on Asphalt Ridge in northeast Utah.



MAP BY STEPHANIE SMITH, GRAND CANYON TRUST



**264:** Number of renewable energy investment grants that the Trust facilitated between 2008 and 2014.





This year, we closed out our \$5 million Renewable Energy Investment Fund with more than \$100,000 in grants for renewable energy and energy efficiency equipment on homes, schools, and community buildings in rural areas of the Navajo, Hopi, Hualapai, and Zuni reservations.

Thanks to you, we are...


## BUILDING RELATIONSHIPS AND PROSPERITY IN TRIBAL COMMUNITIES





In 2014, the Native American Business Incubator Network served over 20 individual clients and worked with more than two dozen businesses to help clarify their business goals. Our partnership with Northern Arizona Center for Entrepreneurship and Technology continues to give our clients access to over 60 professional mentors, and we have built a network of a dozen Navajo and Hopi mentors who help our clients navigate the unique challenges of launching a business on the reservation.





**20:** Individual clients served by the Native American Business Incubator Network.

The Trust's work to facilitate Inter-Tribal Gatherings among Colorado Plateau tribes continued in 2014 with gatherings in Tuba City and Havasupai, Arizona. The aim of the Gatherings is to spark renewed use of traditional knowledge and practices among tribes to address the impacts of climate change.


In 2014, Gathering participants began many coordinated activities. They mentored local farmers and gardeners in low-water farming techniques; helped to establish farmers' markets; led workshops on the preservation of heirloom seeds and the threat of genetically modified seeds; and led planting parties to restore local watersheds. Additionally, a Colorado Plateau Inter-Tribal Learning Center has been created to share the work of the Gathering process in the communities of Moencopi and Tuba City.





Evaluating tourism alternatives with Navajo tribal leaders and ASU tourism professors.

We have made major strides in assisting the Save the Confluence families in keeping the controversial Escalade tramway development at bay (see page 3). However, world-class tourism possibilities and the highly depressed economy of the western Navajo region will continue to attract questionable proposals. Therefore, as a companion effort to our fight against the Escalade, we are helping regional Chapter leaders, community development organizations, businesspeople, and other partners initiate a thoughtful economic development planning process. This will ensure that any future development will be locally-driven and culturally appropriate.



#### Thanks to you, we are...

## STANDING UP FOR UTAH'S WILD PLACES



Stakeholders meet above Valley of the Gods in San Juan County, Utah to discuss Utah's Public Lands Initiative. TIM PETERSON

This year, we have made two important advances in Representative Bishop's Eastern Utah Public Lands Initiative, which seeks to designate new wilderness in the state for the first time in a generation.

First, in a state where the wilderness debate has focused almost exclusively on Bureau of Land Management desert lands for 30 years, we've succeeded in gaining the inclusion of ecologically important Forest Service lands in Representative Bishop's legislation.

Second, we are leading efforts to keep the broader conservation and recreation communities unified in order to ensure that any deal reached will not facilitate development of dirty fuels, making new legislation a net loss for the climate, imperiled species or our precious water resources.

TIM PETERSON



*Our Canyon Lands*, a cinema-quality short documentary produced by the Trust, was previewed in Moab in September for the 50th anniversary of Canyonlands National Park. The film makes the case for realizing the original vision for the park through the creation of a new national monument. You can learn more about the film and view a trailer at www.ourcanyonlands.org.

The campaign for a Greater Canyonlands National Monument will ramp up in 2015 and continue until we reach our goal: a presidential designation that would permanently protect this treasured landscape.

Less than one month's worth: Amount of oil estimated to be present in the Greater Canyonlands region.

Less than 18 days' worth: Amount of natural gas estimated to be present in the Greater Canyonlands region.

**24:** Average number of cultural sites per square mile in Greater Canyonlands, documenting human use from 12,000 years ago to the present. These sites are threatened by oil and gas development.



The treasures within southern Utah's Greater Canyonlands region are irreplaceable and under threat. Oil and gas development, potash, uranium, and tar sands mining, and irresponsible off-road vehicle use are rampant throughout the area. That's why we are asking President Obama to protect 1.8 million acres of public land in this stunning region with a new national monument designation.

## RESTORING THE LARGEST PONDEROSA PINE FOREST IN THE WORLD



SHANE McDERMOTT

**400,000 acres:** size of area to be restored through thinning and prescribed burning over the next decade.





# **2.4 million acres:** total size of the Four Forest Restoration Initiative (4FRI).

After years of hard work, the Four Forest Restoration Initiative's (4FRI) first one million acre restoration project officially launched in early October with the release of an Environmental Impact Statement (EIS). The plan's release is a momentous occasion; never before in Arizona has a forest restoration effort been planned at this scale.

The Trust worked tirelessly throughout the planning process to ensure that the many interested parties remained united around a plan based on strong science. This broad agreement, embodied in the EIS, forms the necessary basis for bold action at the landscape scale.

Following the release of 4FRI's first one million acre project plan, we expect on-the-ground restoration activities to accelerate. Restoration is planned to increase from an average of 2,500 acres per year to more than 30,000 acres per year.

While this has been a ground-breaking year for our Arizona Forests program, it is only the beginning of a long process of seeing restoration actually play out across northern Arizona at unprecedented scales, with enormous positive effects for the forests, wildlife, and communities.







LEFT: Mormon Lake Hot Shots protect 1900s railroad trestle during the Slide Fire of 2014.

U.S. FOREST SERVICE, COCONINO NATIONAL FOREST

Top: A helicopter drops retardant on the Slide Fire. BRADY SMITH, U.S. FOREST SERVICE, COCONINO NATIONAL FOREST ABOVE: Slide Fire at Oak Creek Canyon Overlook. Members of the Carson Hotshots and Mormon Lake Hotshots coordinate retardant drops on the Slide Fire in Oak Creek Canyon. The helicopter can be seen in the background making its drop. BRADY SMITH, U.S. FOREST SERVICE, COCONINO NATIONAL FOREST

#### Thanks to you, we are...

In 2014, the Trust developed a comprehensive livestock grazing plan for the 1.7-million acre Grand Staircase-Escalante National Monument. This reasonable. feasible plan was submitted to the BLM during the "scoping period" for the Environmental Impact Statement process to develop the first-ever grazing plan for the Monument. We intend for BLM to analyze the environmental benefits of the proposal—taking multiple ecological factors into account in addition to grazing alongside their own proposals.

Swallowtail butterfly in the Abajo Mountains. The Trust is bringing forward a forgotten form of wildlife: pollinators such as butterflies, bees, bumblebees, and hummingbirds. Excessive livestock grazing removes flowers and thus their pollinators. ELLEN MORRIS BISHOP

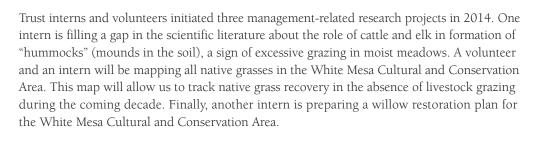







**96%:** Percentage of Grand Staircase-Escalante National Monument that is currently grazed. The BLM, which manages the monument, is currently considering a "Sustainable Grazing Alternative" submitted by the Trust and our partners, which would reduce grazing on this fragile landscape.

We also completed assessments for two ten-year research and restoration plans on two new ungrazed reference areas: Johnson Lakes Canyon, an 800-acre private property easement within the Grand Staircase-Escalante National Monument last grazed four years ago; and the White Mesa Cultural and Conservation Area, a 28,000-acre allotment of the Ute Mountain Ute Tribe within the Manti-La Sal National Forest of southeastern Utah, which will not be grazed for 10 years. These reference areas allow us to monitor and assess what ecosystems could be like without grazing, which dominates public lands throughout southern Utah and the West.






ABOVE LEFT: The Trust is filling a gap in the science literature about the role of cattle in the formation of hummocks. COLLIN SMITH

ABOVE RIGHT: Climate change poses additional challenges to grazing livestock sustainably within the

arid Grand Staircase-Escalante National Monument. ELLEN MORRIS BISHOP
LEFT: New aspen leaves are a favorite of elk, deer, cattle, and sheep, who limit the ability of aspens
to grow into mature trees. ELLEN MORRIS BISHOP

**GRAND CANYON TRUST:** 

**30**Years of Protecting the Colorado Plateau



land in the heart of Grand Staircase-Escalante National Monument; turned these parcels over to the Bureau of Land Management for inclusion in the monument. SHANE MCDERMOTT



**2012:** Banned uranium mining on 1.1 million acres around the Grand Canyon. KANAB CREEK URANIUM MINE. MICHAEL COLLIER

**2005 – 2014:** 2,200 volunteers donated 120,000 hours to over 200 conservation

projects through the Volunteer Program.

**Now:** Fighting development of the world's

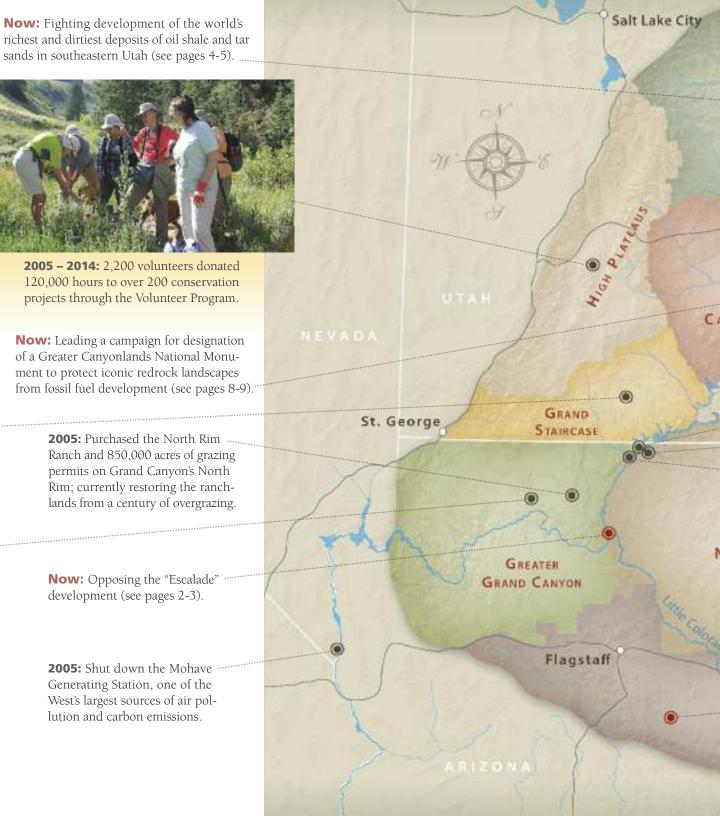
sands in southeastern Utah (see pages 4-5).

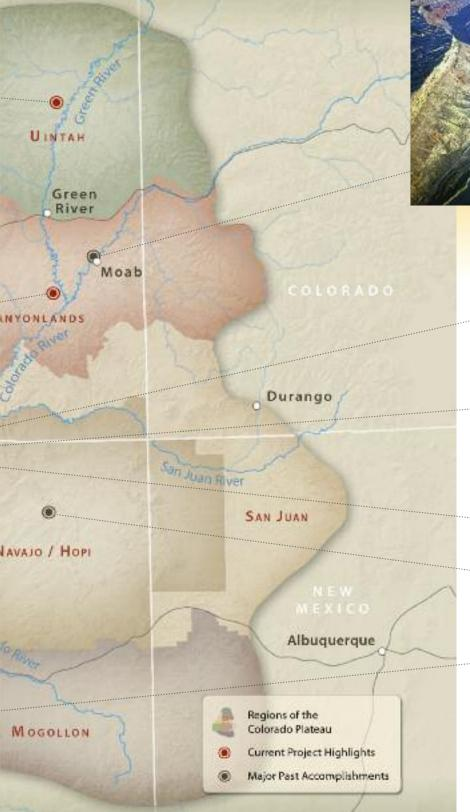
Now: Leading a campaign for designation of a Greater Canyonlands National Monument to protect iconic redrock landscapes from fossil fuel development (see pages 8-9).

> 2005: Purchased the North Rim . Ranch and 850,000 acres of grazing permits on Grand Canyon's North Rim; currently restoring the ranchlands from a century of overgrazing.

**Now:** Opposing the "Escalade" development (see pages 2-3).


2005: Shut down the Mohave Generating Station, one of the West's largest sources of air pollution and carbon emissions.







**2004:** Spearheaded removal of 16 million tons of uranium tailings poisoning the Colorado River near Moab, Utah.



**1992:** Passed the Grand Canyon Protection Act, which changed the way Glen Canyon Dam was operated in order to protect resources downstream along the Colorado River. RON NIEBRUGGE



**1991:** Negotiated sulfur dioxide pollution controls on Navajo Generating Station, the largest source of air pollution in the Canyon. MICHAEL MELFORD


**2008 – 2014:** Facilitated investments in tribal renewable energy projects totaling \$7 million.

**Now:** After participating in years of planning, helping to lead the largest forest restoration program in U.S. history in northern Arizona in order to protect human and ecological communities from catastrophic wildfire (see pages 10-11).



**1981:** Idea for Trust hatched on a Grand Canyon river trip with Martin Litton, Huey Johnson, and Salley Ranney. The Trust was officially launched in 1985.

## PARTNERING WITH PRIVATE LANDOWNERS FOR CONSERVATION



The Colorado Plateau Conservancy (CPC) was launched in 2014 to protect private and state lands within and adjacent to national parks and monuments, as well as wilderness-quality land.

An agreement with a landowner will allow the CPC to purchase a conservation easement over an 800 acre inholding in the Grand Staircase-Escalante National Monument known as "Johnson Lakes" for restoration. We have raised \$1 million to enable the transaction, and an additional \$100,000 to initiate a multi-year riparian restoration project on the property.



We have successfully secured trail easement donations from three landowners and are working with the BLM to create a seven mile nature trail along the San Juan River between the popular Sand Island campground and the small community of Bluff, UT (which ironically lacks public access to the river that flows through town). Trail construction is anticipated to occur late in 2015.

600 rooms and 3 kivas: Sites inhabited between 920 and 1260 AD at Yucca House National Monument which have never been excavated. A recent land donation to the Colorado Plateau Conservancy will more than quadruple the monument's size.



MICHAEL COLLIER




**7 miles:** Length of the nature trail to be created along the San Juan River near Bluff, UT.

This year, the CPC has also facilitated the proposed donation of a 160 acre property adjacent to Yucca House National Monument that will allow for the protection of several archeological sites. Located near Colorado's Mesa Verde National Park, the 34-acre Monument protects one of the largest Ancestral Puebloan ruins in the Four Corners area. The donated property will be transferred to the National Park Service.

## Thanks to you, we are...

## RESTORING RANCHLAND AND SUPPORTING CUTTING-EDGE SCIENCE IN NORTHERN ARIZONA



On the North Rim Ranch, we focus on protecting and restoring the ecological, cultural, and scenic integrity of 850,000 magnificent acres on the North Rim of the Grand Canyon. Working in partnership with federal agencies, we employ the best science-based land management to achieve conservation and restoration goals.

In 2014, we created a unique climate change adaptation plan that identifies specific impact areas on the ranches. Next, we will craft a strategy for adaptation and management. Our priorities are to increase the resiliency of forests to climate change, protect and restore water resources, ensure healthy grazing practices, and reduce threats from invasive species.

Through the hard work of our volunteers using camera traps, we now know where mountain lions, bighorn sheep, mule deer, and other animals are roaming. Animals need healthy habitat, and that means landscapes that are connected, protected and restored. In places where connections have been severed, we are designing solutions that will knit back together critical habitat.



Vast spaces inspire people on the North Rim Ranch. We are busy training the next generation of conservation leaders through field-based education that connects people to the rhythms of this compelling place.





**15:** number of partners—agencies, universities, and other organizations participating in the North Rim Ranch Research and Stewardship Partnership



Volunteerism is at the heart of the work you support at the Trust: building a grassroots movement of people who speak for the land. Our volunteers not only get great work done; they become allies and activists who can be called upon to defend public lands and preserve our beloved landscapes for future generations.

- 🧓 In 2014...
- **285** volunteers participated in Trust projects.
- **23** conservation projects were completed by volunteers.
- **15,500** hours were donated to wildlife habitat restoration, climate change research, grazing reform, and renewable energy work on public lands and in Native American communities.
- **38** "Big Deal Botanists" were unleashed to collect the information necessary to reform unsustainable grazing practices on public lands in southern Utah.
- **101** youth volunteers ages 14-25 participated in on-the-ground conservation projects.
- **6,800** hours were contributed by 9 youth interns who gained valuable experience as conservation professionals.
- **11** miles of the Paria River were treated for invasive tamarisk and Russian olive plants by Trust volunteers. This seven-year project, now complete, was awarded the Landscape Stewardship Award from the Public Lands Foundation in September.

Sue Smith and Dorothy Lamm

Sue Smith, a retired IT specialist from Silicon Valley, always loved plants and hiking. Now Sue has become a critical part of our Big Deal Botanist volunteer training team. Next year, she will realize a lifelong dream and pursue her master's degree, focusing research on plant communities in the White Mesa Cultural Conservation Area, which will greatly enhance the Trust's efforts at grazing reform.

"I volunteer with [the Trust] for many reasons: they work on hard and important issues, like uranium mining and air quality, over-grazing of public lands, and much more. The staff is seriously committed to their mission. Plus, they are great fun and excellent cooks. I get to visit blank places on the map. The botanical data we gather is used very effectively to protect public lands."

-Dorothy Lamm, volunteer since 2009








"Many of my favorite [Trust] memories actually take place in the car [with Mary O'Brien] on the way to and from work sites. Utah is a big place. It takes a long time to get from Castle Valley (where I was living in Mary's guest house) to just about anywhere. This time was full of talk about conservation in Utah, climate change, the changing face of conservation, and quite a bit about my own activist efforts back at school. That time has been invaluable to me in charting a way forward this semester and will have a lasting effect on my perspectives throughout my life."

-Collin Smith, Utah Forest Intern 2013-2014

#### Thanks to you, we are...

## STORYTELLING THROUGH MAPS: VISUALIZING CONSERVATION STORIES

Imagine taking a journey across the forests of southern Utah or surveying the development threats surrounding the Grand Canyon from the comfort of your home computer. The Trust's Geographic Information Systems (GIS) program is making this possible. Through interactive web mapping, you now have a front row seat to conservation threats, issues, and accomplishments across the Colorado Plateau.



In 2014, we launched the "What Our Forests Could Be" interactive web map, which takes you on a photo tour comparing ungrazed healthy ecosystems to grazed locations across the three national forests of southern Utah. This map has been used as an educational and engagement tool for the public, a recruiting tool for volunteers, and a reporting mechanism for on-the-ground conditions. In 2015, we will bring you more interactive story maps to help elevate public awareness of conservation issues.









Good maps have the power to change the way people understand conservation issues. Throughout 2014, the GIS program has implemented cartographic standards to ensure our printed maps are beautiful and attention-grabbing.

Using database-driven GIS software, we perform analysis of our treasured landscapes in order to better understand the looming pressures that threaten them. In 2014, we performed detailed analysis of potential land trade parcels considered in Utah Representative Bishop's Public Lands Initiative which helped to ensure our departure from dirty energy and the protection of threatened and endangered species and precious water resources. We also performed an analysis of northern Arizona's ponderosa pine forests for the Four Forest Restoration Initiative that contributed to the coalition's planning process for the 2.4 million acres slated for restoration.

**The GIS program** is a primary source for Colorado Plateau region maps that non-profits, government agencies, and private stakeholders use to advance conservation.

## 2013 DONORS

The Grand Canyon Trust's work is made possible through the generosity of all of our contributors. Below we list extraordinary financial contributions by name, but please know that we have a heartfelt appreciation of everyone's support. Thank you for caring, for your confidence, and for contributing at whatever level is meaningful to you!

#### **■** Foundations

Arizona Community Foundation Beagle Foundation BF Foundation Ruth H. Brown Foundation The Christensen Fund Conservation Alliance The Darby Foundation George S. and Dolores Doré Eccles Foundation Enterprise Holdings Foundation Environmental Fund of Arizona Ann and Gordon Getty Foundation Grand Canyon Conservation Fund

Foundation The William and Flora Hewlett Foundation Theodore N and Annette M Lerner

Richard K. and Shirley S. Hemingway

Foundation My Good Fund Trust National Fish and Wildlife Foundation National Forest Foundation New Land Foundation The David and Lucile Packard Foundation Nina Mason Pulliam Charitable Trust The Rodel Foundation of Arizona SB Foundation Temper of the Times Foundation

The Emily Hall Tremaine Foundation The Trinchera Blanca Foundation The Walbridge Fund

Wiancko Charitable Foundation Wilburforce Foundation

#### **■** Corporations

The Wyss Foundation

Arizona Raft Adventures The Nature Conservancy State of Arizona US Forest Service

#### **\$10,000**

Kevin Albert John and Betsy Bloch David Bonderman Philip Broenniman Tv Cobb Élizabeth Coker Yarrow and Margaret Durbin Jeane Erley Henry and Kate Faulkner William and Carolyn Franke Mark and Alice Freitag Bill and Ioan Grabe Bud Marx John and Laurie McBride Iohn Milliken The Miracle Ticket Fund Marcey Olaios Ordway 1991 Charitable Lead Trust William and Eva Price Michael Samek Jennifer Speers Bazy Tankersley Ioanna Turn

#### \$9999 to \$5000 Ionathan and Kathleen Altman Foundation

Valerie Amerkhail

Carter E Bales Owen and Patricia Baynham Ty and Holly Burrell Bertram I. and Barbara Cohn Fund Iim and Penny Coulter I. Taylor and Suzanne Crandall Lyle Dethlefsen Iamie Gates Catharine Hawkins Fund Tom Hoyt Korban Fund Ken and Mary Ellen Mylrea Joseph Orr Ionathan and Biba Parker Thomas and Jamel Perkins The Riverbend Fund Rick and Frances Rockwell Bob Sanderson Warren and Katharine Schlinger Foundation David Schwarz Janice Shaffer John Viola

#### ■\$4999 to \$1000

I. Alic John Anzalone Alan and Judith Appelbaum Cvnda Arsenault Michael Ashcraft AtLee Family Foundation

Austin Smalley Living Trust Dave Barger Peter and Nancy Benedict Bruce Berger Jeff and Ann Bingaman Iohn Blaustein Eugene Bliss Cass Blodgett Guv Blvnn Dale and Joani Boose Albert and Brenda Butzel Gerald Cahill and Kathleen King Lou and Ellen Callister John and Theresa Cederholm Iohn Cogan Kim Colter and Elaine Menke Richard and Margaret Cronin Joseph and Elizabeth Davidson Kelvin Davis Ann Dunlap Harry and Elizabeth Easton Pamela Eaton David and Shelly Eberly Joan Egrie Frank Ellis Louis Fishman GAG Charitable Corporation Bob and Jane Gallagher Craig Gasser Eugene Grant Family Foundation William and Jean Graustein L. Dale Griffith Glen and Pam Hait

Margaret Hall Ginger Harmon Bill Hedden and Eleanor Bliss John and Rebecca Hildebrand Melvyn Holzman and Jane Ryland Wesley and Sunny Howell Phillip Johnson Sarah Krakoff

Michael Kurtz Kenneth and Dorothy Lamm John Leshy Therett Lewis Park Loughlin

Chuck McDougal and Denise Hudson Matthew McWright Henry Miller M. Ellen Mitchell John Molenar William Mooz Bernard Morenz Gary and Kary Myers Paul and Antje Newhagen James Nystrom Bob and Mary O'Brien Owen Olpin

Duncan and Christine Orr

Roger Palmenberg Steve and Debi Ouarry Michael Quinn The Jim and Patty Rouse Charitable Foundation David Schaller Marc and Cathy Scheineson Tom Schrickel William and Nancy Shott Philip Smith Sidney Stern Memorial Trust Randall Stutman Dean Taylor Peggy Taylor Tim Tilton Patrick Von Bargen Lee Wales and Bonnie Beck Truman and Wanda Waugh Norm and Cathy Weeden Stephen White Tom and Kay Whitham Whitman College Donald and Susan Wilson Fund George and Frieda Zinberg Foundation

James Harrison

Richard Hayslip

Catherine Heberding

Tim Hart

■\$999 to \$500 Paul Allare Ethan and Sandra Alvea Patricia Angell Cvnthia Barry Patrick and Deborah Beatty Barry Bergman and Rachel Orlins Myles Billheimer Barbara Brown Buena Vista University Peter and Priscilla Carson Laura Cotts Bill and Dale Crisp Iames and Sherrie Croker Robert Dawson Spencer Denison and Kara Horner Tom Depaolo Sam Downing Carolee Campbell Elizondo David Engelman David Erley W.H. Faulkner Nigel and Jeanne Finney David Flatt Alice Gibb Terry and Monica Goddard Craig Groves and Victoria Saab Kurt and Carol Grow John and Jolene Hall Brent and Monica Hample

Arthur Hellman Thomas and Diane Higgins Ben Hufford and Carol Taylor Alan and Mary Joslyn Iames Keene Mark Klebanoff and Mary Anne Christy Susan Klenner Bill and Gisela Kluwin Thomas Lavin Mark Lazar John and Deb Ledington Ronald LeMahieu Daniel Lentz Dr. Stephen Lex Max Licher John and Nancy Lowe Don Mabey John and Miki Magvar Jane Majeski Lois Mansfield Gary McNaughton and Susan Schroeder Jim and Kathy Merrill Lee Minor Zina Mirsky David Monet Frank and Susan Morgart Daniel Mount Edward Norton Perry and Leah Pahlmever Michael and Elizabeth Paine Charles and Karin Park Duncan and Eva Patten Norm and Melinda Payson Margaret Piety Lollie Plank Amy Prince Richard Pritzlaff Thomas Prose Melissa Riparetti-Stepien RMR Family Foundation Iane Robinson Scott Scheffler Ted and Mary Jo Shen Linda Sheppard-Howard Jacob Sigg Katherine Skinner David Smith Aubrey Sonderegger Jesse Spikes Richard and Zondra Sunseri Carol Swarts, MD Doug Thomas and Carol Zazubek Theodore Truex Fileen Tsai Richard and Susan Turner Martha vonRosenstiel F. Helmut and Caroline Wevmar

Robert Whitehorne

Edward Witten and Chiara Nappi

**\$499** to **\$250** Briggs and Pat Ackert William and Susan Ahearn John and Darcy Allen Homer Anderson John Arthur and Joni Sutherland Fritz Aspev Russell Atha Bob and Linda Attiveh Gary Austin Julian Babad Ralph and Jean Baierlein Charles and Diana Bain Richard Baskin Mark Baumohl Brian Beer Peter Belmont Melanie Boone Cathi Borthwick Jane Brady John Brewer Rex Bronnenkant Mathieu Brown Rodney Duane Carlson Ioan Carroll Iames Case Eve Chenii Chris and Anne Christensen Mark and Linda Colville. Eric Conn Andrew and Wendy Cookler Stephan Coonrod and Cheryl Clark Richard and Darlene Copp Warren and Patricia Corning Richard and Hanna Cortner Julia Cox Rick and Debbie Davis Don and Barbara DeMuth Noel and Klancy DeNevers Scott Denko David and Susan Domin Thomas Dresner Kathryn Drydyk Paul and Marilyn Duncan Genie Duv Jerome and Linda Elkind Family Foundation Dwavne and Liz Elrod Brenda Epstein Iohn Evans Trina Feldman Barbara Felton Bert Fingerhut and Caroline Hicks Tami Fraser Steven and Katrina Freer William and Carolyn Gaylord Larry George James Gilpin

Nicholas Giordano John and Ginger Giovale Donald Goldman Aline Goodman Allen Greenberg Kristi Greenfield Gary and Connie Grube Linda Guarino Lloyd and Mary Ellen Guptill Deborah Hall Elizabeth Halloran Harold Hansen Loren Haury Brian Heaney Charles Hodges Patrice Horstman Lyn Huber Nancy Hull Victor and Susan Jacobson Harper and Cynthia Johnson Robert Jonas Dennis and Joanne Keith Robert and Karen Kennedy Al Kisner James and Renee Knight Kathrvn Kobe Robert Koppe Norm and Helen Kyle Paul and Carol Lamberger R.L. Latterell Mark Levine Mimi Levitt Paul Liebert James and Judith Lipman Sandy Mailliard Lyman and Dorothy Manser Michael Marstellar and Eve Ross Steve and Cydny Martin Marcia Matthies Ken McGinty Raymond and Lesley McPeek William Morgan William Morrison Iim Munoz Richard and Mary Jeanne Munroe William F. and Mary B. Murdy Fund Fred Murray Monica Heaney Nackard Foundation Madeline Nelson Richard Neubauer Richard and Cynthia Nigro Chip Norton Daniel Norton Jerome and Roberta Ostrov Clayton and Annabelle Parr Donald Phillipp Rachel Pike Nancy Pottish

J.M. and Linda Powers Steve Price Flizabeth Rad Habib Rathle Nancy Replogle Christopher Richter Dan and Ann Rigby Ioan Roberts E.L. and Audrey Robinson Alice Roe Ruth-Ann Rohman Ioanne Amter Roll Fund William Roskin Ioan Healev Ross Lisa Rutherford Alan and Mary Ann Sanborn David Schleicher Brian Schneider and Susan Kovarik Gary Schultz Ford and Susan Schumann Foundation James Scott Matthew Scott Pat Shank Paul Shaphren Dan Shein Richard Shepherd Larry Soll Spring Street International School David and Gillian Stewart Gillian Stoker Carol Swettman Mike Swindle Norman and Barbara Tanner Tom Tebbe David Tiers Rebecca Tsosie. Leon and Nancy Tucholski Eberhard Uhlenhuth Steve and Amy Unfried Utah Zoological Society Sean and Regina Vance Richard and Vickie Van House Stephen and Christine Verkamp Washington International Tax Study Group Susan Weber Peggy Wenrick Duffie Westheimer Charles Wilkinson George and Barbara Williams Anne Wilson George and Gail Wood Susan Woolf John Wright Ryan and Deborah Wubben Iames Yurchenco and Amy Lauterbach Stuart Zemel

# THE GRAND CANYON TRUST AND NORTH RIM RANCH, LLC

North Rim Ranch LLC is a subsidiary of the Grand Canyon Trust.



### STATEMENTS OF FINANCIAL POSITION

for the twelve months ended December 31,2013

ASSETS	2013
Current Assets:	
Cash and cash equivalents	\$3,079,391
Contributions receivable	2,761,725
Note receivable	11,002
Livestock inventory	14,895
Prepaid expenses	31,028
TOTAL CURRENT ASSETS	5,898,041
Non-Current Assets:	
Breeding herd	174,563
Property and equipment, net of accumulate	
depreciation of \$181,137	1,808,795
Investments	5,910,890
Conservation easement	1,295,000
Beneficial interest in remaider trust	48,092
Note receivable, net of current portion	58,073
TOTAL NON-CURRENT ASSETS	9,295,413
TOTAL ASSETS	\$15,193,454
LIABILITIES AND NET ASSETS	
Current Liabilities:	
Account payable	\$159,558
Accrued expenses	69,677
TOTAL CURRENT LIABILITIES	229,235
Net Assets:	
Unrestricted	9,430,103
Temporarily restricted	3,935,350
Permanently restricted	1,795,000
TOTAL	15,160,453
Non-controlling interest	-196,234
TOTAL NET ASSETS	14,964,219
TOTAL LIABILITIES AND NET ASSETS	\$15,193,454

### STATEMENTS OF ACTIVITY

for the twelve months ended December 31, 2013

Revenues:	
Grants and contributions	\$3,956,007
In-kind contributions	457,235
Membership income	465,984
Investment income	468,680
Cattle revenue	62,197
Change in value of beneficial interest	
in remainder trust	4,976
Loss on sale of land	-77,056
Other income	23,864
TOTAL REVENUES	5,361,887
Expenses:	
Program services	3,411,095
Education	223,029
TOTAL PROGRAM SERVICES	3,634,124
Development and membership	389,747
General and administrative	283,247
TOTAL SUPPORT SERVICES	672,994
TOTAL EXPENSES	\$4,307,118
CHANGES IN NET ASSETS BEFORE NON-CONTROLLING INTEREST	1,054,769
Less: change in net assets attributable to	
non-controlling interest	137,497
Changes In Net Assets for Controlling Entities	1,192,266
BALANCE, DECEMBER 31, 2012	13,749,482
Changes in net assets	1,054,769
Net contributions	159,968
	,
BALANCE, DECEMBER 31, 2013	\$14,964,219

## ARE YOU READY TO MAKE AN EXCEPTIONAL DIFFERENCE? Join the Turquoise Circle Today



Havasupai Falls shane mcdermott

As a member of the Turquoise Circle, you will receive:

- Invitations to "Hot Topics at the Trust" webinars featuring the Trust's executive director, key staff, or other experts to get inside information on the latest issues on the Plateau.
- Insider updates sent twice a year to provide a deeper look at the issues and work your investment is supporting.
- An invitation to our annual Turquoise Circle adventure and banquet.
- Recognition in our annual Report to Donors.

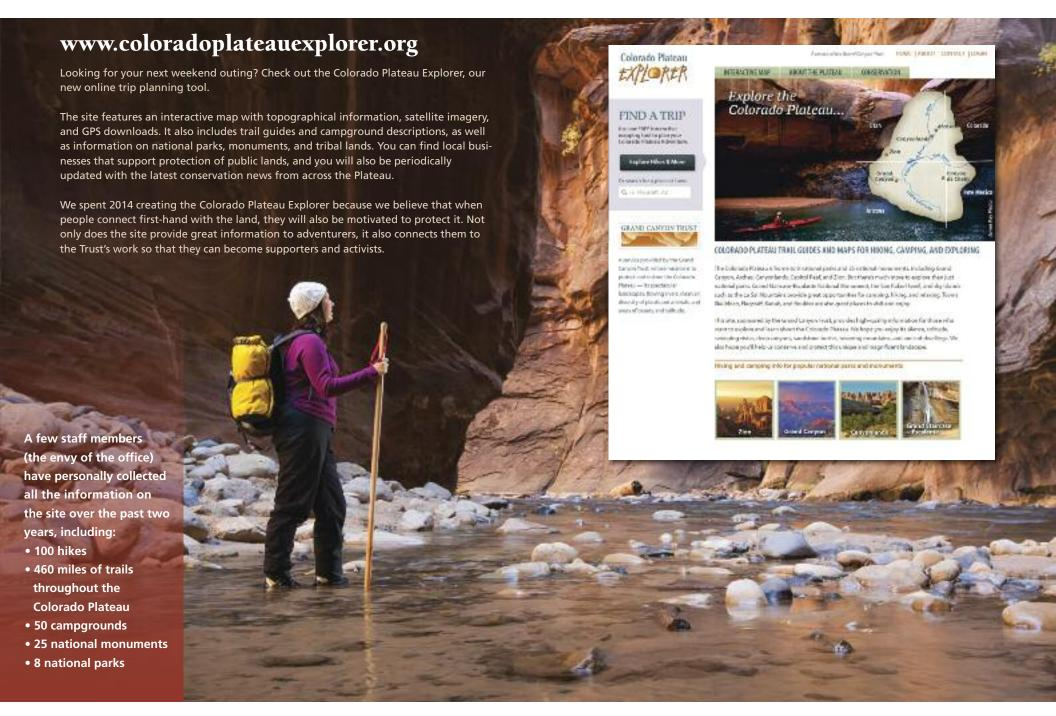
For more information, please contact Tory Syracuse at 928-774-7488 or tsyracuse@grandcanyontrust.org.

The turquoise waters of the Colorado Plateau sustain some of the region's most special places, such as Havasupai and the Little Colorado River.

The Turquoise Circle is a special community of donors who have made a significant commitment to sustain and advance Grand Canyon Trust's work.

With annual gifts of \$1,000 or more, Turquoise Circle members provide the Trust with the core financial support we need to fulfill our mission.

## THE COLORADO PLATEAU EXPLORER: YOUR TOOL FOR YOUR NEXT ADVENTURE



# SAVE THE DATE! Online Art Auction Starts November 20

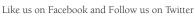


This year, your holiday shopping can benefit the Grand Canyon Trust! From November 20-27, works by painter Chloe Hedden (chloehedden.com) will be auctioned off online, with half of the proceeds donated to the Trust's work to fight dirty energy development in Utah (see pages 4-5). Learn more and place your bid starting November 20th at www.32auctions.com/chloe-notarsands.











Bill Hedden, Executive Director

----

**Headquarters Office** Darcy Allen, Senior Director of Administration Ethan Aumack, Senior Director of Conservation Programs Deon Ben, Native America Program Associate Roger Clark, Director of Grand Canyon Program Ashley Davidson, Communications Manager Ed Grumbine, Director of North Rim Ranch Program Natasha K. Hale, Native America Program Manager Ellen Heyn, Recreation Outreach Associate Cerissa Hoglander, North Rim Ranch Program Associate Neil Levine, Staff Attorney Rick Moore, Director of Recreation Outreach Andrew Mount, Volunteer Program Associate Phil Pearl, Director of Colorado Plateau Conservancy Adrianne Sanchez, Finance Associate Evelyn Sawyers, Senior Director of Finance Tony Skrelunas, Director of Native America Program Stephanie Smith, GIS Manager Christine Sweeter, Membership & Administrative Associate Tory Syracuse, Director of Development Anne Mariah Tapp, Director of Energy Program Emily Thompson, Volunteer Program Associate Kate Watters, Director of Volunteer Program Tom Sisk, PhD, Senior Science Advisor, North Rim Ranch

#### **Utah Offices**

Eleanor Bliss, Executive Associate
Jane Butter, Utah Wildlands Program Associate
Dave deRoulhac, Utah Forests Program Associate
Dave Erley, Utah Forests Program Associate
Mary O'Brien, Director of Utah Forests Program
Tim Peterson, Director of Utah Wildlands Program

Editors: Bill Hedden and Tory Syracuse Design: Joan Carstensen Design Illustrations: Zackery Zdinak Printing: Arizona Lithographers





The Grand Canyon Trust offers a wide variety of adventures for its members, including weekend hiking and up to 14 day river trips.

For more information, please contact Tory Syracuse at 928.774.7488 or tsyracuse@grandcanyontrust.org.

www.grandcanyontrust.org